



## **Notice to Mariners-Initial Maritime Safety Information**

**Marine Operations: Leask Marine** 

Ltd

Organisation submitting information and for whom the work is being conducted.

**Contact Details:** 

Operations Manager - Craig Laughton

Office - 01856 874725

**Details of the works programme** 

Title: **Renewables for Subsea Power Decommissioning** 

Dates: 10-04-24 to 31-05-24

Vessel Operation onsite:

**MV C-Odyssey** 





**C** Force



Uskmoor



**Mocean RSP offshore site-Southwest of Copinsay Location:** 

**Operation Summary:**  The operation will be conducted by Leask Marine and will include the recovery of

Blue X device (WEC).

**Proposed Vessel Route:**  Main Vessel Route Hatston Pier, Kirkwall to "Mocean RSP offshore site" southwest

of Copinsay.

VTS will be notified of all operations and movements.

**Details of any** areas to be avoided:

Vessels are requested to maintain a minimum distance of 250m from the stated

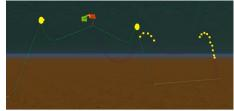
coordinates submitted.


**Details of** lights, buoys and other navigational aids

Mooring buoys are marked with the Colour yellow - flash yellow light - 1 FY5s - Light

range 1nm.

Subsea buoys/ Floats as per image below:







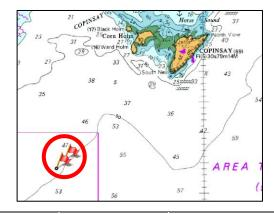
Instructions to vessels:

Vessels involved will be keeping continuous listening watch on Channel 16 and 6 and will display appropriate lights and marks as required by the International Rules for Preventing Collisions at Sea.

Mariners are requested to give the works a wide berth.

## **Positions of the Asset:**

Mooring/ Asset	Lat/Long	Easting	Northing
NW	58°52.116' N, 002°44.814' W	514596.52	6525448.30
NE	58°52.116' N, 002°44.286' W	515104.02	6525450.25
SE	58°51.852' N, 002°44.286' W	515105.94	6524960.32
SW	58°51.852' N, 002°44.814' W	514598.37	6524958.37



Name: D Koshy Signature: D Koshy Date: 09/04/2024

